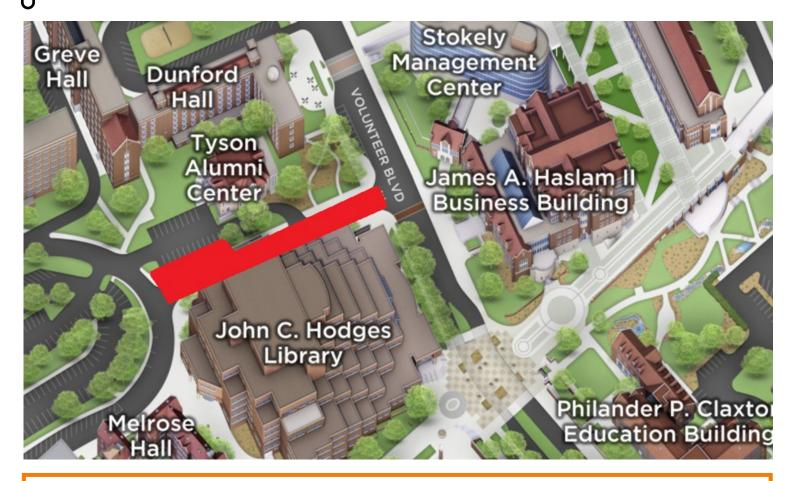


GETTING AROUND UT - Construction time on Rocky Top April, 2024 Issue #95

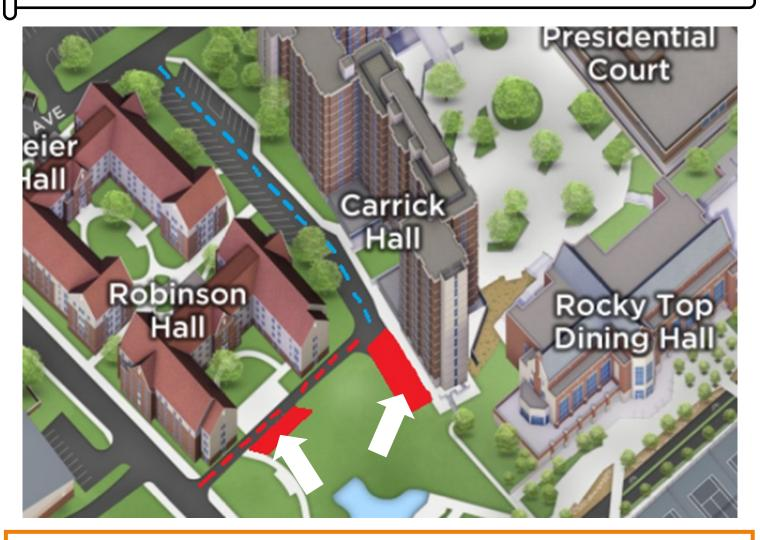
Communication Line Upgrades



- Melrose Ave from Volunteer Blvd to Melrose (in front of Tyson Alumni House) will be closed starting Monday, April 1st – Friday, April 26^{th,} 2024 marked in red
- Part of S12 Tyson Alumni House parking spaces will be narrowed due to construction fencing
- One space is closed for electric service installation
- Section of sidewalk on the northside of Melrose will be closed
- Sidewalk next to Hodges will remain open
- One lane for service vehicles/dock access to remain on Melrose

GETTING AROUND UT - Construction time on Rocky Top April, 2024 Issue #95

Stormwater Park Repairs



- 5 spaces between Robinson and pond site will be blocked from April 1st – May 30th, 2024 marked by white arrow
- Area behind Carrick Hall will be closed April 1st through May 30th, 2024 marked by white arrow
- Francis Street with red dashes will be closed on April 8th and April 30th
 Only Two days for crane install and removal
- Francis Street marked in blue dashes will be two-way only on the days the crane is installed and removed April 8th and April 30th
- 20th St is expected to remain open during this work

PARKING & TRANSPORTATION

GETTING AROUND UT - Construction time on Rocky Top April, 2024 Issue #95

Change in street patterns near Caledonia and Lake Ave due to construction

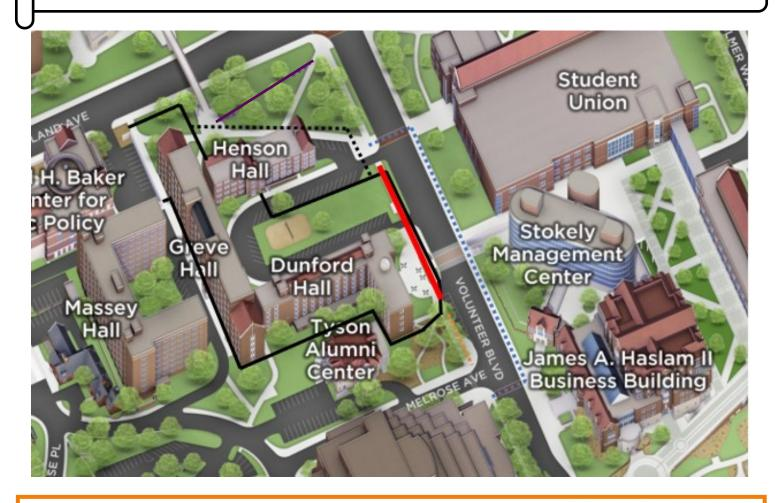




- Road closures in red do not walk in the street
- Areas marked in solid red indicate road closed
- Red dotted arrows indicate one-way traffic from Cumberland on 22nd and Montcastle (city streets)
- Orange line indicates two-way traffic for Lake Avenue Garage
- Yellow dashed line is pedestrian pathways around closure

GETTING AROUND UT - Construction time on Rocky Top April, 2024 Issue #95

Haslam II construction area and pedestrian paths



- Sidewalk section closed in red do not walk in the road
- Pedestrian pathways around closure marked in blue
- Solid black line is current closure
- Dashed black line remainder of site closure on June 1, 2024
- Purple represents pathway that will be created to access the Pedestrian Bridge - which will remain open through construction!!!
- DETOUR

 Bus pull off on the west side of Volunteer will remain accessible - dashed orange line is walking path to bus stop only

PARKING & TRANSPORTATION

GETTING AROUND UT - Construction time on Rocky Top April, 2024 Issue #95

Andy Holt Residence Hall construction area and pedestrian path





- Sidewalk section closed in red do not walk in the road
- Pedestrian pathways around closure marked in blue
- Solid black line is site closure
- White arrow at the top of the picture is the location of new pedestrian accessible curb cuts

PARKING & TRANSPORTATION

GETTING AROUND UT - Construction time on Rocky Top April, 2024 Issue #95

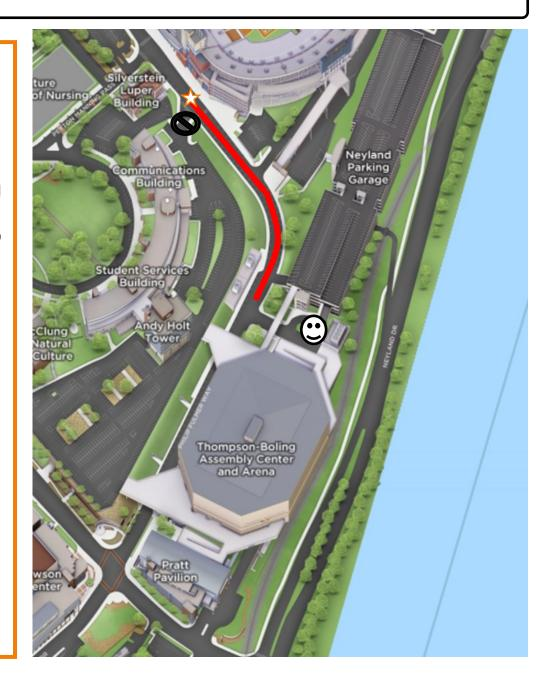
Steam Line Project on Fulmer

March 27, 2024

- Steam line starts at Neyland Stadium vault marked with white star
- Construction fencing will go up and excavating is expected to start about Apr 15
- G5/30 exit onto Fulmer is closed
- Project will end at G10 in Aug/ Sept 2024

Late summer

- G10 entrance off Phillip Fulmer will close
- Alternate entry will be through staff 5A to access garage smiley face





SIDEWALKS TO REMAIN OPEN BUT
TEMPORARY REROUTES WILL OCCUR